23/00616/FUL

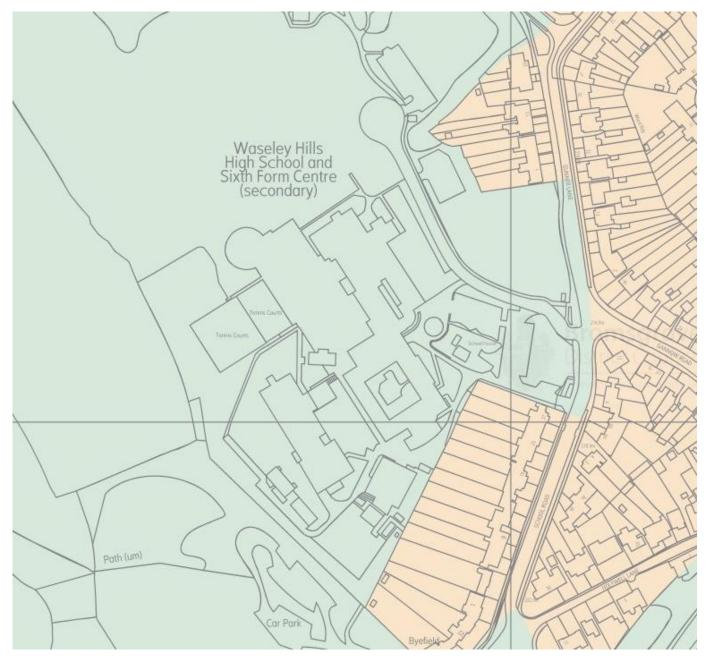
Waseley Hills High School , School Road, Rubery, Worcestershire, B45 9EL

Phased demolition and construction of replacement school, including new Multi Use Games Area (MUGA), landscaping and associated works.

Recommendation: Grant subject to conditions



Proposals Map



Key

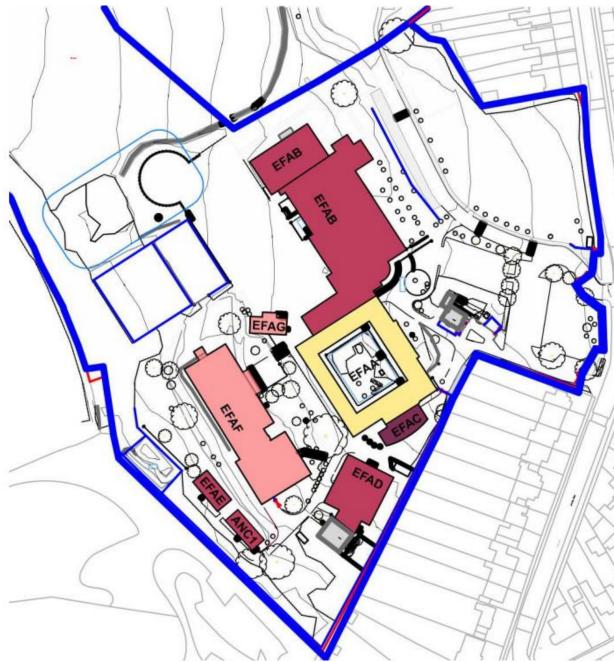
Residential Area BDP19, BDP7

Green Belt BDP4

Satellite View



Existing School



Кеу

EFAA – English, Business and Enterprise Centre, Textiles;

EFAB – Main Hall, Drama Studio, Music, ICT, MFL, RE, History, Business Studies, Sports Hall and Sports Studio;

EFAC – Sixth Form area, Sociology and careers office;

EFAD – Crafts block, Art, ICT and DT;

EFAE – Mobile classroom (out of use), previously used as office;

EFAF – Dining area, ASD / SEND base, Science, Maths and Library;

EFAG – Geography;

ANC1 – Mobile classroom (out of use);

Photographs of existing buildings



Main Entrance, looking northwest



Site access road, looking northwest towards main entrance



School Road, looking northeast



Block EFAB entrance from playground/hardstanding, looking south

Photographs of existing building



Block EFAA west side of quadrangle, looking northwest



Gunner Lane and bus stop, looking southeast



Main Entrance, looking east



Across playing fields to school, looking southeast

Photographs of existing buildings



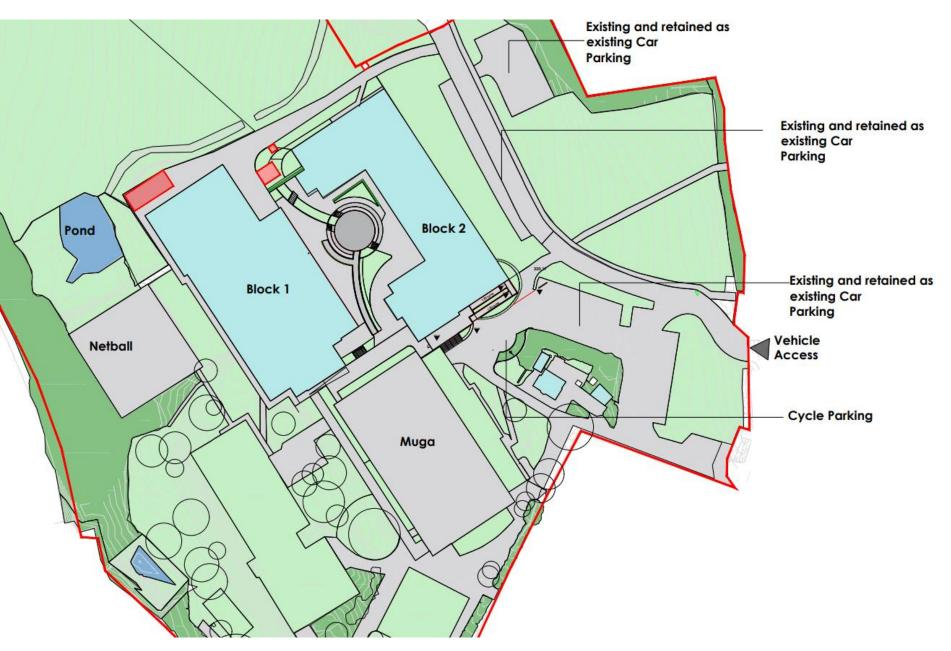
Block EFAA east side towards Main Entrace, looking northwest



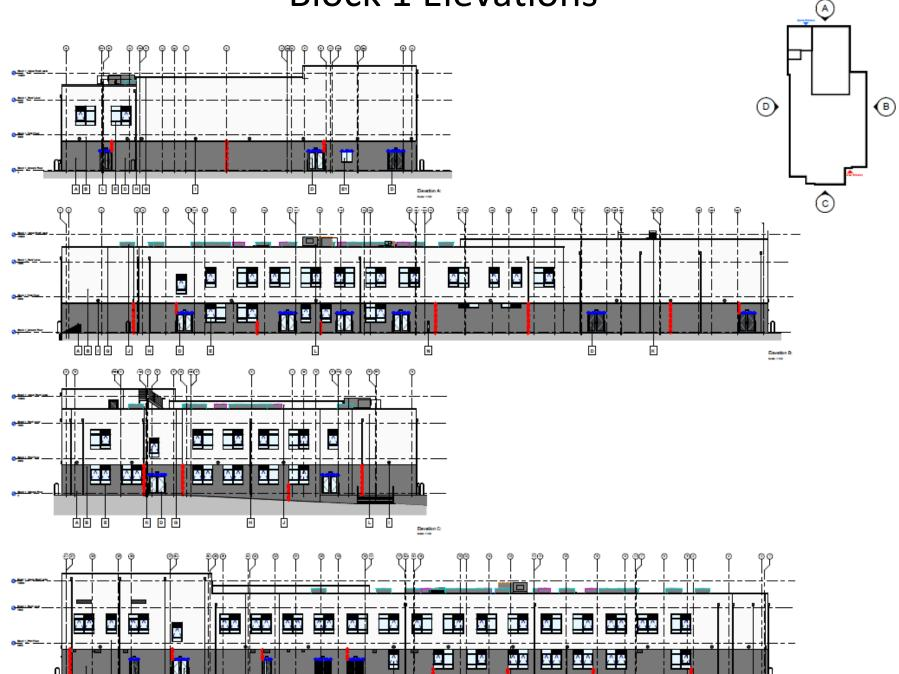
Proposed Site Plan

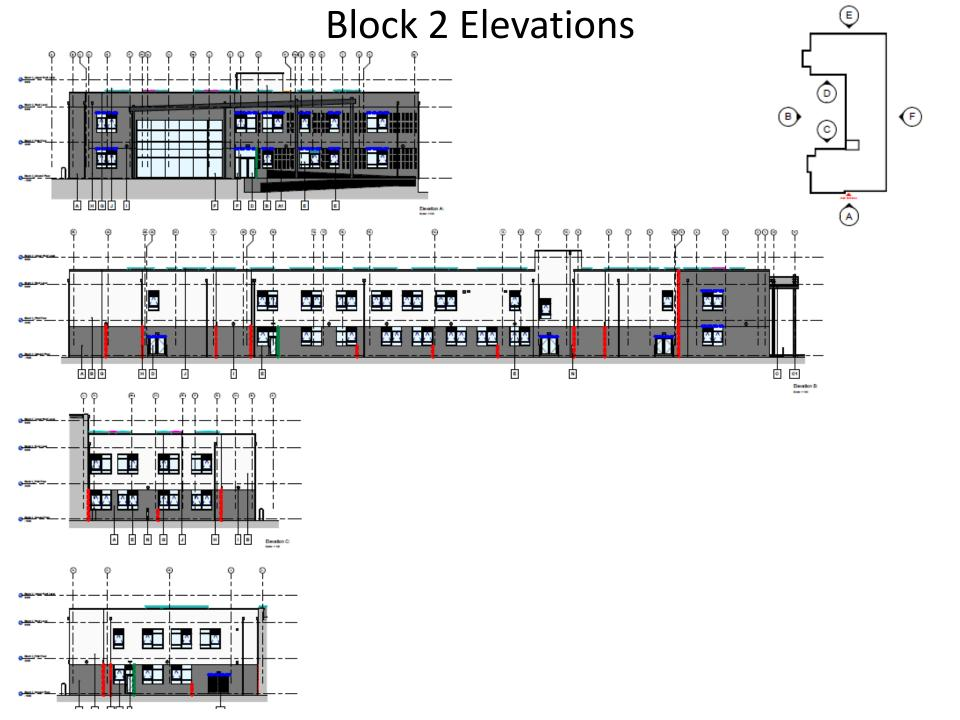


Proposed Site Plan (Enlarged)



Block 1 Elevations





Block 2 Elevations



Proposed Phasing



Key

- 1. Phase 1
- 2. Phase 2
- 3. Phase 2b
- 4. Phase 3
- 5. Phase 3b
- 6. Phase 4

Proposed Phasing

- 1. Demolition of Geography Block (EFAG)
- 2. Earthworks and Construction of Block 1
- 3. Decant of existing school facilities into Block 1
- 4. Demolish existing EFAA, EFAB and surrounding blocks
- 5. Construction of Block 2 and adjacent MUGA (multi use games area)
- 6. Demolition of remaining blocks
- 7. Completion of external landscaping and hardstanding

Existing Sports Provision

Running Track Generi Sports Netball courts

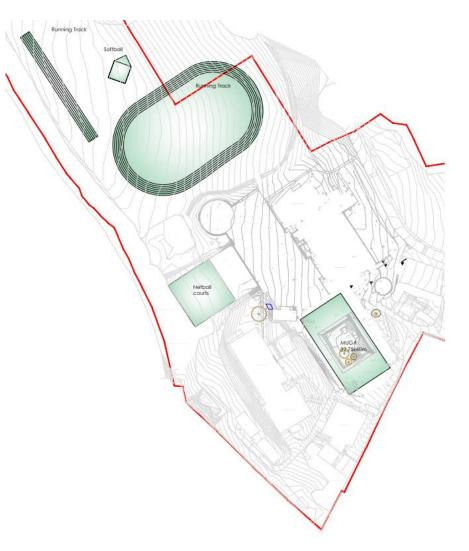
Summer Sports

Winter Sports



Proposed Sports Provision

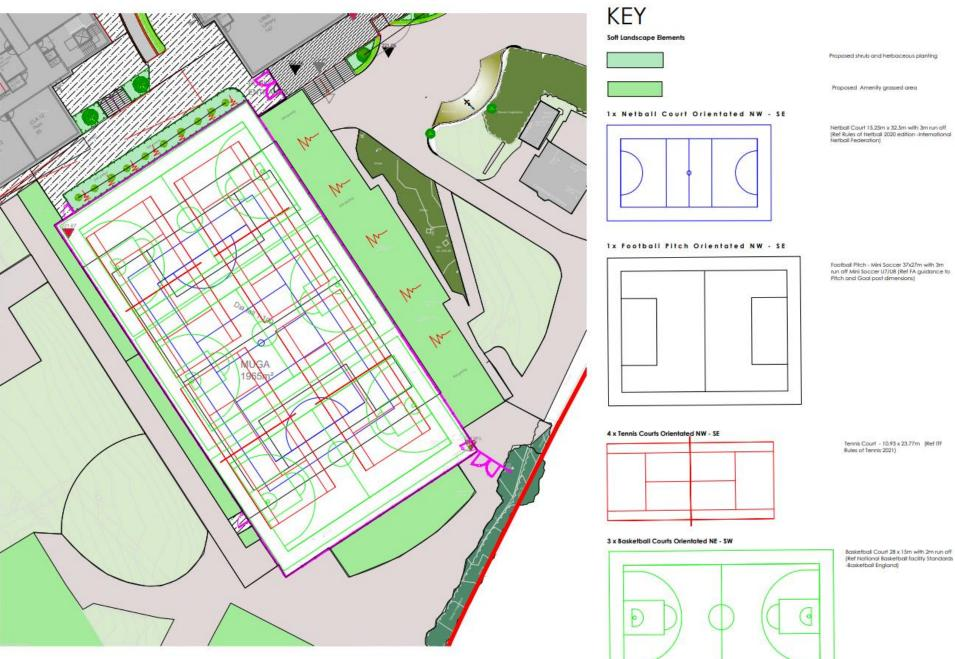
Summer Sports



Winter Sports



Proposed MUGA



Proposed Soft Landscaping



CGI of the Front Elevation to the School (Block 2)

It is the intention of this proposal to provide a new high-quality teaching environment and bold intervention to the site.

The proposed development has been developed in close collaboration with the Central Regional Schools Trust and the DTE and has been designed to respond to a significant number of constraints on the site. It will serve to enhance the local education provision and contribute to providing a clear, cohesive, and secure whole to the site.

The new school has been oriented to respond to the physical constraints of the site evolving to create a secure enclosure for the pupils whilst simultaneously addressing the public face of School Road and Gunner Lane by creating a contemporary and aspirational form The school proposal is intended to be an innovative development utilising and showcasing the most up to date environmental and carbon reduction credentials through the zero carbon (NZCO) technologies and building design. A target only fitting of a new school developed in this climate of environmental awareness and sustainable design.